AGENDA REGULAR DRAINAGE MEETING

- 1. Open Meeting
- 2. Approve Agenda
- 3. Approve Minutes November 7, 2018 Regular Drainage Meeting

Documents:

11_7_2018 - DRAINAGE MINUTES.PDF

- 4. DD 55-3 Lat 9 Discuss, With Possible Action, Landowner Concerns Curt Bunte to Present Drone Footage
- 5. DD 41, 77, 123, 128, 143 And Big 4 Main Approve Change Order #2

Documents:

6771.2 -CONTRACTOR AND ENGINEER SIGNED CHANGE ORDER 2.PDF

6. DD 34 - Discuss, With Possible Action, Post-Construction Erosion Control

Documents:

20181108154453422.PDF

- 7. DD 25 Approve Cancellation Of Contract With Farm Tile Pro
- 8. DD 25 Discuss, With Possible Action, Updates To Project
- DD 25 Lateral 3 Discuss, With Possible Action, Investigation Summary For Work Order #226

Documents:

6510.6 - DD25 WO226.PDF

10. DD 38 - Discuss, With Possible Action, Investigation Summary For Work Order #231

Documents:

6739 - DD38 WO231.PDF

11. DD 86 - Approve Work Order Request #236

Documents:

DD 86 WO 236 REQUEST.PDF DD 86 WO 236 MAP.PDF DD 86 WO 236 EMAIL.PDF 12. DD 124 - Set Time For December 5, 2018 Landowner Meeting

Documents:

DD 124 MEETING.PDF

 DD 146 - Discuss, With Possible Action, Investigation Summary For Work Order #228 Documents:

6950.1 - DD146 WO228.PDF

14. DD 148 - Discuss, With Possible Action, Updates Regarding Work Order #227

Documents:

DD 148 WO 227 UPDATE EMAIL.PDF

 DD 165 - Discuss, With Possible Action, Investigation Summary For Work Order #232 Documents:

6905 - DD165 WO232.PDF

- 16. Discuss, With Possible Action, Legal Opinion Regarding Drainage Clerk Position
- 17. Other Business
- 18. Adjourn Meeting

REGULAR DRAINAGE MEETING

11/7/2018 - Minutes

1. Open Meeting

Hardin County Board of Supervisor Chairman, BJ Hoffman, opened the meeting. Also present were Supervisors, Lance Granzow and Renee McClellan; Hardin County Engineer, Taylor Roll, via teleconference; Landowner, Jeff Hoversten, via teleconference; Drainage Clerk, Tina Schlemme.

- 2. Approve Agenda Granzow moved, Hoffman seconded to approve the agenda as presented. All ayes. Motion carried.
- 3. Approve Minutes

Granzow moved, Hoffman seconded to approve the minutes of the October 31, 2018 regular drainage meeting. All ayes. Motion carried.

4. DD Big 4, 41, 77, 123, 128 And 143 - Approve Change Order #2

Schlemme presented Change Order #2 for Hands On Excavating to move the completion date from November 30, 2018 to May 1, 2019. The Trustees agreed that to stay consistent with previous actions, they will not approve the date change until the completion date has occurred and all efforts by the contractor have been made to complete the project. Granzow moved, McClellan seconded to table any action and invite Hands On to attend the next regular drainage meeting. All ayes. Motion carried.

- DD 1 Discuss, With Possible Action, Needed Spot Repairs
 It was discussed that the county engineer's department was not interested in performing the spot repairs needed in the
 road ditch of D35. Granzow moved, McClellan seconded to table any action and for CGA to combine this item with the
 DD 25 railroad boring project. All ayes. Motion carried.
- 6. DD 25 Discuss, With Possible Action, Landowner Concern Schlemme updated the Trustees that landowner, Leland Coburn, was unhappy with the blowout remaining in his field. Granzow moved, McClellan seconded to table any action as the water is flowing and the railroad is cooperating now so the blowout should be fixed this next year. All ayes. Motion carried.
- 7. DD 161 Approve Work Order Request #234

Schlemme updated the Trustees that CGA heard back from the landowner who had called in the district problem stating that he believes it's all private tile issues. The Trustees agreed to close the work order and document the landowner's response.

- DD 167 Discuss, With Possible Action, Status Of Work Order #208 Schlemme updated the Trustees that tenant, Robert Jensen, stated the water is not flowing right now and is coming out of the hole and onto the ground. Granzow moved, McClellan seconded to send CGA out to check the flow status and report back. All ayes. Motion carried.
- DD H-F 1 Discuss, With Possible Action, Update To Work Order #140 Schlemme stated that she spoke with tenant, Joe Scallon, who stated he removed some of the willow trees but not all of them. He no longer farms the land so will not be completing the task. Granzow moved, McClellan seconded to hire a contractor via the lottery system to remove the rest of the trees. All ayes. Motion carried.
- 10. Other Business

DD 22 - Hoversten called during the meeting to discuss the culvert Madden is installing on 180th Street. He still has 220 acres to get out of the field and this road is his only access into town. He would like Madden to hold off on the project until that is done. The Trustees agreed that Roll should contact Madden to communicate this information.

Granzow stated he would like to change the drainage clerk position to full-time and be under the management of the Board of Supervisors. They would like to begin budgeting this item as soon as possible to begin July 1 at the latest. McClellan moved, Granzow seconded for Schlemme to contact Drainage Attorney, Mike Richards, to verify that this position could be under the management of the Board and not the Auditor. They asked Schlemme to decide if she would be interested in this position. All ayes. Motion carried.

11. Adjourn Meeting

McClellan moved, Granzow seconded to adjourn the meeting. All ayes. Motion carried.

Change Order

No. <u>2</u>

Date of Issuance: October 26, 2018	_ Effective Date: _	October 17, 2018	
Project: Drainage District Repairs Owner: Drainage	ge District C	Owner's Contract No.:	
Contract:	Γ	Date of Contract: May 2, 20	18
Contractor: Hands On Excavating	E	ngineer's Project No.:6771.	2
The Contract Documents are modified as follow			
Description: Due to weather conditions in fall, con .	ntractor requests an e	extension of project comple	tion date.
Attachments (list documents supporting change E-mail from contractor requesting Change Order #			,
CHANGE IN CONTRACT PRICE:	CHAN	GE IN CONTRACT TIM	IES:
Original Contract Price:	Original Contrac	t Times:	Calendar days
\$149,516.85	Substantial con	mpletion (date): 11-30-2018	3
Increase from previously approved Change Order No. $\underline{1}$ to No. $\underline{1}$:	[Increase] [Decr No. <u>1</u> to No. <u>1</u> :	ease] from previously appro	oved Change Order
\$ 30,911.50	Substantial cor	npletion (days): 0	
Contract Price prior to this Change Order:	Contract Times	prior to this Change Order:	
\$180,428.35	Substantial completion (date): 11-30-2018		3
Increase of this Change Order:	Increase of this (Change Order:	
\$ 0.00	Substantial completion (date): 5-1-2019		
Contract Price incorporating this Change Order:	Contract Times	with all approved Change C	Orders:
\$180,428.35	Substantial cor	npletion (date): 5-1-2019	
RECOMMENDED: ACCEPT	TED:	ACCEPTED:	Verified by PDFfiller
By CONSTRUCTION By:		By: <u>Jacob h! Alandosa</u>	
	er (Authorized Signature		thorized Signature)
Approved by Funding Agency (if applicable):		Date: <u>10/30/2018</u>	
- PP		Date:	

EJCDC C-941 Change Order	
Prepared by the Engineers Joint Contract Documents Committee and endorsed by the Construction Specifications Institute.	
Page 1 of 2	

Lee Gallentine

From:	Jacob Handsaker <handsaker@gmail.com></handsaker@gmail.com>
Sent:	Wednesday, October 17, 2018 8:35 AM
То:	Lee Gallentine
Subject:	Re: DDBig 4 project

Lee,

Yes an extension for the entire remaining parts. I would like the extension to may 1 of 2019. We will likely work on it thru the winter if weather allows. Could you also feel them out on the option of pulling in dual wall 8" on the job by dean brights place.

Thank you.

Jacob Handsaker Hands On Excavating LLC Handsaker Farms 12676 290th St Radcliffe, Ia 50230 O. 5158992394 C. 5154606294 E. <u>handsaker@gmail.com</u>

Is there anything more that I can do just for you?

Please forgive any errors or misspellings as this correspondence was sent via a mobile device.

On Oct 17, 2018, at 8:16 AM, Lee Gallentine <<u>LGallentine@cgaconsultants.com</u>> wrote:

Jacob,

Just a couple of questions. First, what date do you want the extension to and second I assume that you want an extension for the entire remainder of the contract, not just the Big 4 portions of the contract. Just let me know. Thanks,

Lee

Sent from my U.S.Cellular[©] Smartphone

------ Original message ------From: Jacob Handsaker <<u>handsaker@gmail.com</u>> Date: 10/17/18 7:30 AM (GMT-06:00) To: Lee Gallentine <<u>LGallentine@cgaconsultants.com</u>> Subject: DDBig 4 project

Lee,

I'm writing to request an extension on completion date of the big 4 project. I'm requesting this extension due to weather delays of multiple projects this summer.

Today we are finishing up in Radcliffe and will move equipment to DD34 to do the keyway at the top of the waterway.

Thank you.

Jacob Handsaker Hands On Excavating LLC Handsaker Farms Radcliffe, Iowa 50230 P. 515 460 6294 F. 1-800-852-8337 E. <u>handsaker@gmail.com</u>

www.handsonexcavating.com

Is there anything more that I can do for just you?

Drainage District:

#34

Repair Summary:

- A postconstruction field review found that surface water had caused erosion and shifting of broken concrete bank stabilization at transition between the grassed waterways and the upper end of main open ditch in the SE¼ SW¼ Section 20 T86N R22W.
- Graded area and installed rock curtain wall with engineering fabric per the detail on the attached e-mail that had been sent to the contractor.

Contractor Time and Materials (spent while CGA was on-site):

See attached Tabulated Contractor Time and Materials Sheet.

Additional Actions Recommended:


- As of the last site visit, the contractor had not seeded the disturbed grassed portion of the work area. This needs to be done.
- Monitor the area for additional erosion at upper end of main open ditch. If additional erosion occurs, the surface water flows may justify installation of a headwall with upstream stilling basin.



Date	Totals	10/15/2018
Workman (hrs)	15	15
Excavator (hrs)	6	5.5
Riprap (tons)	100	100
Engineering fabric (ft)	130	130

Tabulated Contractor Time and Materials





3/CADD/6428 - Outist Erosion Map.dwg - CGA Plan - 11-08-18 - 10:48am - JVS35

Lee Gallentine

From:	Lee Gallentine
Sent:	Tuesday, March 28, 2017 3:48 PM
То:	Jacob Handsaker
Subject:	DD 34
Attachments:	6428 - Erosion Issues (Add) - DD #34.pdf; 6428 - Warranty Issues - DD #34.pdf

Jacob,

At last year's completion hearing the following issues arose:

- Some of the broken concrete that was placed as bank stabilization had moved and is partially blocking one of the tile outlets. Attached are some pictures (6428 Warranty Issues DD #34). The District Trustees would ask that you move the broken concrete before they accept the project and release your project retainage.
- At the top/start of the riprap, some erosion has occurred. Attached are some pictures showing the erosion along with a sketch showing some proposed work in this area (6428 Erosion Issues (Add) DD #34) to remedy the same. The District Trustees would like to know if you are interested in performing this work, what the cost would be, and what your timeframe is for completing this. If you are interested, this work would be performed separately from your existing contract. If not interested, please let me know so that the District Trustees can find somebody else.

Please let me know if you have any questions. Thanks,

Lee Gallentine, P. L.S. & P.E. Professional Land Surveyor and Professional Engineer

 Ryken Engineering and Land Surveying

 739 Park Avenue, Ackley, IA 50601

 P: 641.847.3273 | F: 641.847.2303

 103 State Street, Suite 430, Mason City, IA 50401

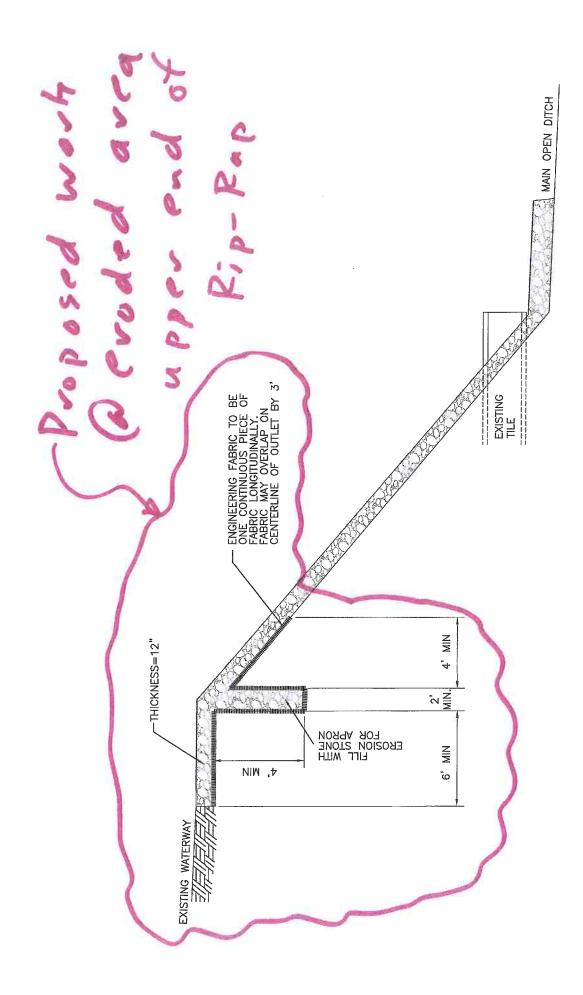
 P: 641.423.1451 | F: 641.423.1659

 511 Bank Street, Webster City, IA 50595

 P: 515.832.1876 | F: 515.832.1932

LeeG@RYKENeng.com | www.RYKENeng.com | Mobile: 515-689-5339

starting Q upper end at Evesion Rip-Rap



, CONSTRUCTION ENGINEERING OBSERVATION REPORT	DATE:	2018-10-15
PROJECT NUMBER: <u>6 425</u> COUNTY, ROUTE, ROAD:	DAYS OF WEEK: SHEET NO.	SMTWFFS OF Z
LOCATION: DD-34		
DESCRIPTION OF WORK AND MATERIAL USED FO NAME, ITEM NO. AND LOCATION	R EACH OPERATION, INC	LUDING CONTRACTOR/SUB
[0:30 - pet to site, 10	nan working	With excalletop
11:00 - 2ª Men should a should up	ep, also 2	nd Load of Rig
<u> </u>	3	· · · · · · · · · · · · · · · · · · ·
t l		······
Roch Key way		
Used yo' of Fabric		
12:35- 3nd Load OF R. p-Rap	shaved af	
12:50- Break for Luniy	-	
1:45 - 1 man Reformed + Norm	Lun 24	
Certify that the work described in this report was incorporated of the second s	ated into this contract unless o Date Prepared:	therwise noted.

Users\Ryken Standard Forms and Procedures\Company Forms\Construction Engineering Observation Report (1)

CONSTRUCTION ENGINEERING OBSERVATION REPORT PROJECT NUMBER: COUNTY, ROUTE, ROAD: LOCATION: $PP-34$	DATE: DAYS OF WEEK: SHEET NO.	2015-10-18 SMTWTFS 2 OF 2
DESCRIPTION OF WORK AND MATERIAL USED F NAME, ITEM NO. AND LOCATION 2:05 - 970 Lord of R.	FOR EACH OPERATION, INCL p = Rap Showed	UDING CONTRACTOR/SUB
3:55- told Brett web & seeding it i	about 59 Freeding Righ avax	birt alour
Found sink hole \$00 Found Hohe 16422×6 Gelly G	- 150 Ft North t.le Vissil	ot outlet
4:00 - almost completed spreading soil around	Rech cortain walk to press it up	t seading lell
<u>Y:05 - Left Job Site</u> toy totals ; Crew Hour <u>excoutor Hour</u> R.p-Rap t	1415 -5.5	- 4 Loads total

I Certify that the work d	escribed in this report was incorporate	ed into this contrac	t unless otherwise noted.	
Observer's Signature:	2g/ gitte	Date Prepared:	2018-10-23	
Reviewed by:		Engineer		
			Date Reviewed	

Eng Fabric - 2 pieces 40' Long

+ 2piecos

25' 0049

Users\Ryken Standard Forms and Procedures\Company Forms\Construction Engineering Observation Report (1)



















CONSTRUCTION ENGINEERING OBSERVATION REPORT PROJECT NUMBER: <u>6428</u> COUNTY, ROUTE, ROAD: LOCATION: <u>DD-34</u> DESCRIPTION OF WORK AND MATERIAL USED FOR NAME, ITEM NO. AND LOCATION	DATE: DAYS OF WEEK: SHEET NO.	20/45-10-12 SMTWTFS LOF 2
11:45 - arrived at site - see phitos	to see how	Bad errousion wy
12:10 - LeFt 5:He		
I Certify that the work described in this report was incorpora Observer's Signature: Reviewed by:	nted into this contract unless of Date Prepared: Engineer	otherwise noted. 2018-10-12

Date	Reviewed
Luco	1001101100


_

~

Users\Ryken Standard Forms and Procedures\Company Forms\Construction Engineering Observation Report (1)









		ч. Ч
CONSTRUCTION ENGINEERING OBSERVATION REPORT	DATE:	10/26/18
PROJECT NUMBER:	DAYS OF WEEK: SHEET NO.	SMTWTES
LOCATION: DD34 Open diren Heroin		
DESCRIPTION OF WORK AND MATERIAL USED FOR NAME, ITEM NO. AND LOCATION	REACH OPERATION, INC.	LUDING CONTRACTOR/SUE
QUINTO # 1 (PAVING NAW), VINTO # C. NW COR OF dRIVE @ CO. HWY (NW FROM # 1	4, SET NEW 3/4"×2) NEW COT # 411	IR ON FIRED drive
	TO SURF. SWALL, THEN	S. TO OPENI dITCH
RACEMENT SHOTS # 414 - 426, ALSO SHOT due	AT GARDING LIMITS# 42	7 - 433.
LOOKS GOOD: BUT NO GRASS SEED /ET	T. 10:30 A.M. LEFT JU	<u>.</u>
	······································	·
	· · · · · · · · · · · · · · · · · · ·	J
· · · · · · · · · · · · · · · · · · ·		· · ·
	· •	
	·	
		•
	• . i	-
-		
-	5.	
		· · · · · · · · · · · · · · · · · · ·
I Certify that the work described in this report was incorpora Observer's Signature:	ited into this contract unless o Date Prepared:	therwise noted.
Reviewed by:		Date Reviewed
Tours Ruken Standard Forms and Procedures Company Forms (Construction Engine	Pering Observation Report (1)	

π(1)

•

х х	
	6428 DD34 10-26-18RB
379,3550082.644,4938429.199,11	53.370, CMP 15" TOP
380,3550162.262,4938432.934,11	54,937,CMP 15" TOP
381,3550240.734,4938434.278,11	55.0/4, CMP 15" TOP
382,3551069.070,4938330.625,11	53.080, FL 21"CONC TILE
383,3551073.515,4938325.834,11	53.059, FL 21"CONC TILE
384,3550978.986,4938446.531,11	52.247, FL 22"CONC TILE
385,3550981.261,4938443.074,11	52.328,FL ZZ CONC TILE
386,3550873.192,4938595.251,11	51 ± 150 , FL 22 CONC TILE
387,3550880.997,4938586.035,11 388,3550977.477,4938438.106,11	51.525, FL 22 CONC TILE 56 997 FL 4"PLST TTLE
389,3551062.915,4938320.192,11	502007 FL 4 FLST TILE 57 A65 EL ATOLST TTLE
390,3551082.395,4938314.551,11	59 628 CS
391,3550988.572,4938433.899,11	59-050-6S
392,3550887.415,4938579.226,11	
393, 3550765, 991, 4938667, 124, 11	53.119, TOP 32"CONC TILE@4"PLAST CON
394,3550745.918,4938670.375,11	53.102, TOP 32"CONC TILE@TURN
395,3550882.361,4938584.106,11	51.231, FL 22"CONC TILE
396,3549815.701,4938716.671,11	58.425,ir38 y6586 flsh
397,3549563.627,4938721.972,11	58.425,Cogo
398,3549564.186,4938721.950,11	49.268,fn] e-n
399,3549451.435,4938620.675,11	
400,3549440.166,4938639.442,11	56.460,fnl se-nw
401,3549620.897,4938564.602,11	54.963,tnl se-nw
402,3549814.908,4938500.455,11	
403,3549823.525,4938499.891,11	57.164,tnl se-e
404,3549822.075,4938716.816,11	58.822,tnl s-w
405,3549814.566,4938352.833,11 406,3549769.566,4938352.964,11	58 822 hub
407,3549814.996,4938500.426,11	
408,3549770.040,4938515.290,11	
409,3549770.630,4938717.619,11	
410,3549929.739,4938499.164,11	
411,3549846.252,4938362.672,11	64.474,CPT 3/4X2
412,3550802.007,4938652.238,11	57.946,GS BLOWOUT
413,3550782.643,4938662.468,11	
414,3550682.253,4938640.173,11	58.772,GS RIPRAP
415,3550667.143,4938632.954,11	58.423,GS RIPRAP
416,3550655.877,4938623.834,11	57.946,GS RIPRAP
417,3550676.566,4938652.238,11	
418,3550670.351,4938661.983,11 419,3550661.713,4938671.602,11	
420,3550650.679,4938662.533,11	58 847 GS RTPRAP
421,3550636.235,4938645.109,11	58.386.GS RTPRAP
422,3550643.571,4938634.269,11	54.702, TOP RIPRAP
423,3550649.116,4938631.130,11	55.331, TOP RIPRAP
424,3550657.330,4938638.370,11	56.853,TOP RIPRAP
425,3550651.427,4938645.264,11	57.277, TOP RIPRAP
2 426,3550663.063,4938650.389,11	58.094,10P RIPRAP
427,3550618.696,4938660.021,11 428,3550657.772,4938699.767,11	50 080 CS DIRIWORK LIMITS
429,3550677.716,4938680.322,11	58 004 GS DIRTWORK LIMITS
430,3550699.196,4938660.085,11	
431,3550722.240,4938642.050,11	58.857,GS DIRTWORK LIMITS
432,3550669.211,4938599.590,11	59.576, GS DIRTWORK LIMITS
433,3550656.492,4938615.601,11	58.876,GS DIRTWORK LIMITS
502,3549903.778,4938547.070,11	58.000, GRADING LIMITS
503,3549902.081,4938486.264,11	58,000, GRADING LIMITS
504,3549904.778,4938470.890,11	
505,3549906.004,4938466.449,11 506,3549917.971,4938416.097,11	S8 000 GRADING LIMITS
507,3549923.292,4938399.566,11	58.000.GRADING LIMITS
508,3549931.235,4938398.056,11	58.000, GRADING LIMITS
509,3549940.930,4938394.968,11	58.000, GRADING LIMITS
	Page 7

`

Page 7

6428 DD34 10-26-18RB
510,3549948.004,4938391.933,1158.000,GRADING LIMITS 511,3549962.798,4938384.588,1158.000,GRADING LIMITS
511,3549962.798,4938384.588,1158.000,GRADING LIMITS 512,3549985.065,4938373.308,1158.000,GRADING LIMITS
513,3549993.056,4938368.905,1158.000,GRADING LIMITS
514,3550011.185,4938359.817,1158.000,GRADING LIMITS
515,3550026.534,4938354.833,1158.000,GRADING LIMITS
516,3550036.214,4938354.142,1158.000,GRADING LIMITS
517,3550063.892,4938351.934,1158.000,GRADING LIMITS
518,3550080.640,4938349.937,1158.000,GRADING LIMITS
519,3550091.784,4938348.661,1158.000,GRADING LIMITS
520,3550105.484,4938347.093,1158.000,GRADING LIMITS
521,3550129.811,4938343.739,1158.000,GRADING LIMITS
522,3550142.526,4938341.289,1158.000,GRADING LIMITS
523.3550160.824.4938341.132.1158.000.GRADING LIMITS
524,3550178.840,4938340.877,1158.000,GRADING LIMITS
525,3550199.727,4938340.833,1158.000,GRADING LIMITS
526,3550211.239,4938340.813,1158.000,GRADING LIMITS
527,3550251.346,4938339.479,1158.000,GRADING LIMITS
528,3550273.062,4938343.604,1158.000,GRADING LIMITS
529,3550290.392,4938347.637,1158.000,GRADING LIMITS
530,3550322.683,4938355.836,1158.000,GRADING LIMITS
531,3550339.936,4938360.200,1158.000,GRADING LIMITS
532,3550358.428,4938364.179,1158.000,GRADING LIMITS 533,3550365.133,4938365.735,1158.000,GRADING LIMITS
534,3550374.022,4938368.365,1158.000,GRADING LIMITS 535.3550378.512.4938369.905.1158.000.GRADING LIMITS
535,3550378.512,4938369.905,1158.000,GRADING LIMITS 536,3550398.141,4938376.593,1158.000,GRADING LIMITS
537,3550445.879,4938393.038,1158.000,GRADING LIMITS
538,3550471.465,4938399.904,1158.000,GRADING LIMITS
539,3550483.095,4938406.892,1158.000,GRADING LIMITS
540,3550520.252,4938433.086,1158.000,GRADING LIMITS
541,3550569.077,4938463,738.1158.000.GRADING LIMITS
542,3550571.255,4938465.020,1158.000,GRADING LIMITS
543,3550590.130,4938484.553,1158.000,GRADING LIMITS
544,3550607.821,4938503.022,1158.000,GRADING LIMITS
545,3550617.689,4938511.264,1158.000,GRADING LIMITS
546,3550626.351,4938517.755,1158.000,GRADING LIMITS
547,3550627.836,4938518.838,1158.000,GRADING LIMITS
548,3550642.772,4938559.372,1158.000,GRADING LIMITS
549,3550648.854,4938583.501,1158.000,GRADING LIMITS
550,3550639.610,4938599.752,1158.000,GRADING LIMITS 551,3550621.244,4938625.360,1158.000,GRADING LIMITS
551,3550621.244,4938625.360,1158.000,GRADING LIMITS 552,3550605.933,4938643.348,1158.000,GRADING LIMITS
553,3550588.121,4938645.579,1158.000,GRADING LIMITS
554,3550551.794,4938639.765,1158.000,GRADING LIMITS
555,3550541.970,4938633.413,1158.000,GRADING LIMITS
556,3550523.549,4938620.499,1158.000,GRADING LIMITS
557,3550505.315,4938607.236,1158.000,GRADING LIMITS
558,3550447.705,4938567.400,1158.000,GRADING LIMITS
559,3550423.430,4938551.937,1158.000,GRADING LIMITS
560,3550419.526,4938548.431,1158.000,GRADING LIMITS
561,3550411.329,4938546.288,1158.000,GRADING LIMITS
562,3550409.036,4938544.871,1158.000,GRADING LIMITS
563,3550393.696,4938541.646,1158.000,GRADING LIMITS
564,3550334.657,4938520.041,1158.000,GRADING LIMITS
565,3550283.533,4938514.971,1158.000,GRADING LIMITS
566,3550246.686,4938507.653,1158.000,GRADING LIMITS
567,3550223.747,4938506.045,1158.000,GRADING LIMITS 568,3550157.469,4938501.209,1158.000,GRADING LIMITS
568,3550157.469,4938501.209,1158.000,GRADING LIMITS 569,3550129.868,4938506.531,1158.000,GRADING LIMITS
570,3550126.027,4938507.166,1158.000,GRADING LIMITS
571,3550111.569,4938504.931,1158.000,GRADING LIMITS
572,3550106.387,4938504.499,1158.000,GRADING LIMITS
Page 8

Page 8

Drainage District:

#25 Lat 3

Investigation Summary:

- Landowner in NW¼ SW¼ Section 22, Township 86 North, Range 22 West reported water boiling out of ground in area of fenceline beside field near previous repair.
- Visual observation found soil to be totally saturated in area where Lateral 3 tile intersects said fenceline. Adjacent to said intersection, two trees were found to be growing within the fenceline.
- This area is approximately 150 feet upstream of upstream end of previous tile repair.

Contractor Time and Materials (spent while CGA was on-site):

None recorded, only investigation performed.

Additional Actions Recommended:

Based on the above, it appears that tree roots have plugged the Lateral 3 tile. Therefore, CGA recommends the following:

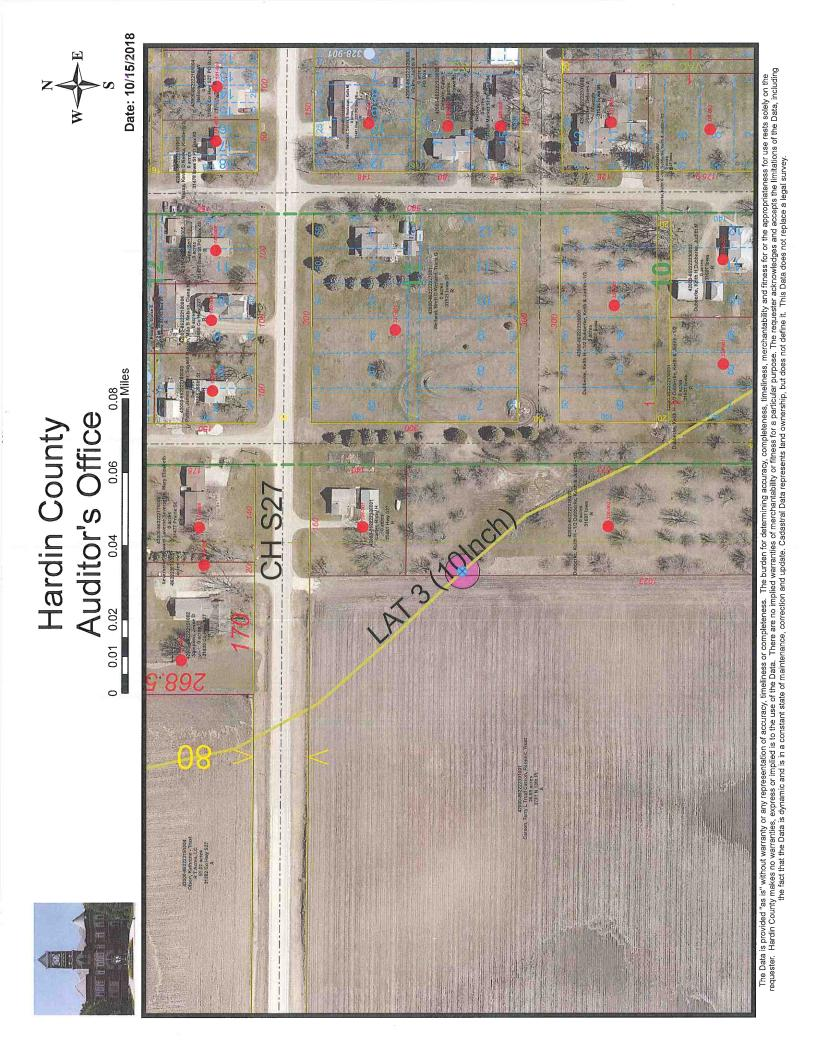
- Remove trees from area affecting Lateral 3 tile and either remove or treat stumps to prevent regrowth.
- Excavate and replace affected Lateral 3 tile with dual wall HDPE and concrete collars. This could be either just at the tree location or from the previous repair upstream to the tree location.
- It is the opinion of CGA that the total construction cost of these repairs would be approximately \$5,000 to \$12,000 (depending on which option is selected). This cost is low enough that neither a hearing nor an engineer's report would be required.





Drainage Work Order Request For Repair Hardin County

Date:	10/15/2018			
Work Order #:	WO00000226			
Drainage District:	Drainage Districts \DI	0 25 (51048	3)	
Sec-Twp-Rge:	22-86-22	Qtr Sec:	SW	
Location/GIS:	86-22-22-326-002			
Requested By:	LaVerne Severseike			
Contact Phone:	(515) 290-2614			
Contact Email:				
Landowner (if different):	Keith Dubberke			
Description:	DD 25 Lat 3 - Water b	oiling out o	f ground, just NV	V of previous repair in apple orchard.
Repair labor, material	s and equipment:			
Repaired By:				Date:
Please reference work	c order # and send stat	ement for s	services to:	Hardin County Auditor's Office Attn: Drainage Clerk 1215 Edgington Ave, Suite 1 Eldora, IA 50627 Phone (641) 939-8111 Fax (641) 939-8245
For Office Use Only				
Approved:				Date:




CONSTRUCTION ENGINEERING OBSERVATION REPORT	DATE:	10/26/18
PROJECT NUMBER: COUNTY, ROUTE, ROAD: LOCATION:	DAYS OF WEEK: - SHEET NO. - ·	SMTWTF
DESCRIPTION OF WORK AND MATERIAL USED FOR NAME, ITEM NO. AND LOCATION	DR EACH OPERATION, I	
TALKED TO LAVERN SIEVERSIEN FENCE LINE. HE NEEDS TO HAVE I		
DR HR WOULD TRY TO FIR IT. WALKED OUT TO PLACE WARRE	1	
DSTREAM & WITHTE FLAG ANEA, TO LOCATION. IM SURE THE GOES UNC TREES NEED TO BE REMOVED AND		o 18" mouskey.
REPLACEMENT THERE ROOT BALLOC		
		· · ·
	HOUSE	
	24" Азн	•
COLN WEI B		· · · · · · · · · · · · · · · · · · ·
10" moresteer	*218	END THE REPAIR
		· · · · · · · · · · · · · · · · · · ·
Certify that the work described in this report was incorpor Observer's Signature:	rated into this contract unle Date Prepared:	ss otherwise noted.
	I	

Users\Ryken Standard Forms and Procedures\Company Forms\Construction Engineering Observation Report (1)


.

.

•



STANDING WHERE TILL REPLACEMENT ENDED, LOOKING UPSTRIEAM



R:\6501 DD25 5-17-18RB.txt

1,3548391.302,4949528.811,1169.931,FL 10"TILE 2,3548381.397,4949551.507,1173.942,TOP INTK GRATE 3,3548389.034,4949554.645,1174.819,UGCABLE FIBER 4,3548415.966,4949575.448,1174.428,CASING SURF DRAIN 5,3548405.662,4949531.602,1174.266,GS EXPLOR AREA 6,3548361.907,4949532.691,1174.838,GS EXPLOR AREA 7,3548315.638,4949533.703,1175.160,GS EXPLOR AREA 8,3548272.610,4949534.632,1175.340,GS EXPLOR AREA 9,3548234.106,4949535.310,1175.280,GS EXPLOR AREA 10,3548257.640,4949582.869,1174.749,SINK HOLE 11,3548260.241,4949600.007,1180.327,CL RR 12,3548417.417,4949600.351,1180.686,CL RR 13,3548419.643,4949627.240,1177.318,TOP CASING 14,3548419.735,4949627.692,1174.316,FL CASING 15,3548419.992,4949489.403,1169.913,FL 10"CLAY TILE 16,3548417.372,4949493.053,1169.907,FL 10"CLAY TILE 17,3548599.446,4949528.407,1175.996,GS POND AREA 18,3548630.794,4949431.005,1175.812,GS POND AREA 19,3548551.975,4949324.400,1175.649,GS POND AREA 20,3548536.702,4949221.784,1175.660,GS POND AREA 21,3548563.306,4949094.542,1175.537,GS POND AREA 22,3548552.751,4948980.600,1175.781,GS POND AREA 23,3548469.453,4948962.017,1175.938,GS POND AREA 24,3548397.818,4949002.053,1175.834,GS POND AREA 25,3548333.259,4949146.421,1175.743,GS POND AREA 26,3548258.828,4949347.878,1175.201,GS POND AREA 27,3548143.776,4949451.066,1175.768,GS POND AREA 28,3548117.557,4949522.293,1176.100,GS POND AREA 29,3548411.803,4948960.713,1175.950,GS PATH 8' 30,3548371.986,4948924.331,1177.047,GS PATH 8' 31,3548307.498,4948886.785,1179.036,GS PATH 8' 32,3548248.120,4948852.247,1180.359,GS PATH 8' 33,3555150.559,4946719.581,1202.123,USGS8012 34,3548241.340,4949669.301,1170.405,TOP PIPE 6"CLAY 35,3548234.828,4949667.930,1171.550,GS PIPE 6"CLAY 36,3548229.031,4949668.704,1171.929,GS PIPE 6"CLAY 37,3548223.695,4949670.151,1172.034,GS PIPE 6"CLAY 38,3548167.936,4949670.750,1169.190,TOP PIPE 12"CLAY 39,3548164.691,4949672.369,1168.420,TOP PIPE 12"CLAY 40,3548091.090,4949811.405,1174.064,TILE LOCATE 41,3548203.224,4949650.874,1173.466,TILE LOCATE 42,3548195.890,4949657.465,1173.533,GS 43,3548222.340,4949652.447,1173.848,FE REMAINS 44,3548260.943,4949657.637,1173.861,GS 45,3548237.909,4949693.640,1173.789,GS 46,3548194.577,4949693.765,1173.682,GS 47,3548150.251,4949695.574,1173.503,GS 48,3548107.763,4949695.707,1173.617,GS 49,3548107.349,4949656.318,1174.511,GS 50,3548100.278,4949652.550,1175.461,UGEL 51,3548084.802,4949650.194,1175.629,UGEL 52,3548091.316,4949663.875,1174.638,UGEL 53,3548118.079,4949710.288,1173.508,UGEL 54,3548123.964,4949744.019,1173.754,UGEL 55,3548125.654,4949778.275,1173.759,UGEL 56,3548087.489,4949776.921,1174.016,UGEL 2 57,3548077.649,4949737.031,1173.832,UGEL 2 58,3548082.272,4949686.956,1174.271,UGEL 2 59,3548091.443,4949663.990,1174.518,UGEL 2 60,3548051.386,4949714.149,1174.055,UGEL 3 61,3548048.480,4949746.269,1173.803,UGEL 3 62,3548055.836,4949782.303,1173.645,UGEL 3 63,3548082.176,4949734.752,1173.860,GS 64,3548124.354,4949738.120,1173.897,GS

-1-

R:\6501 DD25 5-17-18RB.txt

65,3548169.903,4949738.929,1173.907,GS 66,3548211.798,4949741.208,1174.278,GS 67,3548202.533,4949796.097,1174.798,GS 68,3548148.865,4949800.575,1174.310,GS 69,3548096.794,4949802.361,1174.093,GS 70,3548042.813,4949806.696,1174.067,GS 71,3548131.557,4949643.898,1174.697,GS 72,3548131.230,4949636.939,1175.134,TOE 73,3548179.782,4949646.034,1173.372,GS 74,3548180.403,4949628.817,1174.398,TOE 75,3548235.355,4949644.590,1173.958,GS 76,3548235.135,4949632.230,1174.158,GS 77,3548234.891,4949625.367,1175.019,TOE 78,3548282.324,4949689.801,1173.806,GS 79,3548282.647,4949658.466,1173.962,GS 80,3548282.198,4949646.265,1174.234,GS 81,3548281.495,4949633.607,1174.198,GS 82,3548287.586,4949623.125,1174.404,TOE 83,3544583.979,4952327.767,1151.255,CPT 3/4IR 84,3544591.218,4952327.313,1148.679,SIGN ROAD MAINT 85,3544105.140,4953481.535,1137.240,FL 22"CLAY 86,3544105.481,4953480.380,1137.105,FL 24"CMP 87,3544117.404,4953447.517,1141.845,GS TILELOCATE 88,3544134.159,4953404.063,1143.117,GS TILELOCATE 89,3544166.658,4953337.329,1143.162,GS TILELOCATE 90,3544197.793,4953270.653,1142.092,GS TILELOCATE 91,3544229.072,4953201.304,1142.526,GS TILELOCATE 92,3544261.522,4953130.462,1143.351,GS TILELOCATE 93,3544293.411,4953061.076,1144.137,GS TILELOCATE 94,3544326.560,4952991.069,1143.705,GS TILELOCATE 95,3544360.547,4952917.136,1144.288,GS TILELOCATE 96,3544392.348,4952848.167,1146.148,GS TILELOCATE 97,3544423.814,4952779.576,1146.805,GS TILELOCATE 98,3544455.510,4952710.791,1146.959,GS TILELOCATE 99,3544484.930,4952646.886,1147.029,GS TILELOCATE 100,3544502.463,4952609.525,1146.465,GS TILELOCATE 101,3544095.041,4953514.657,1140.700,GS TILELOCATE 102,3544075.393,4953579.557,1141.706,GS TILELOCATE 103,3544048.348,4953661.586,1142.829,GS TILELOCATE 104,3544024.703,4953740.123,1142.597,GS TILELOCATE 105,3543996.829,4953829.677,1142.264,GS TILELOCATE 106,3543968.391,4953922.872,1141.319,GS TILELOCATE 107,3543937.101,4954023.804,1140.820,GS TILELOCATE 108,3543906.800,4954125.339,1140.615,GS TILELOCATE 109,3543877.619,4954220.030,1140.563,GS TILELOCATE 110,3543852.663,4954303.910,1140.256,GS TILELOCATE 111,3543826.470,4954402.318,1139.528,GS TILELOCATE 112,3544104.342,4953483.959,1137.273,FL CLAY COLLAPSE 113,3548774.972,4949252.686,1173.857,TOP CLAY10" 114,3548773.832,4949252.716,1172.922,FL CLAY10" 115,3548774.290,4949251.485,1172.125,FL CLAY10" 116,3548774.468,4949251.638,1172.997,TOP CLAY10" 117,3548764.726,4949251.280,1176.692,GS HIGH TILELOCATE 118,3548738.374,4949246.471,1176.668,GS HIGH TILELOCATE 119,3548702.185,4949236.360,1176.417,GS HIGH TILELOCATE 120,3548658.861,4949228.161,1176.193,GS HIGH TILELOCATE 121,3548777.893,4949253.596,1176.710,GS HIGH TILELOCATE 122,3548781.175,4949254.039,1176.772,GS HIGH TILELOCATE 123,3548790.912,4949257.286,1176.729,GS HIGH TILELOCATE 124,3548802.127,4949261.229,1176.876,GS HIGH TILELOCATE 125,3548780.617,4949252.459,1176.592,GS LOW TILELOCATE 126,3548791.540,4949254.849,1176.883,GS LOW TILELOCATE 127,3548813.703,4949264.244,1177.130,GS LOW TILELOCATE 128,3548827.140,4949270.764,1176.931,GS LOW TILELOCATE

129,3548856.419,4949281.948,1177.057,GS LOW TILELOCATE 130,3548886.383,4949298.404,1177.355,GS LOW TILELOCATE 131,3548918.851,4949316.218,1177.523,GS LOW TILELOCATE 132,3548257.577,4949583.342,1174.851,SINK HOLE INBALAST 133,3548258.145,4949589.613,1177.439,SINK HOLE INBALAST 200,3551978.267,4948400.105,1188.112,TOP 10" VCP TILE 201,3552027.762,4948382.594,1188.409,TOP 10" VCP TILE 202,3551954.698,4948408.829,1191.623,GS FLAG ABOVE TILE 203,3551932.568,4948415.463,1191.447,GS FLAG ABOVE TILE 204,3551903.413,4948424.093,1191.015,GS MARK ABOVE TILE 205,3551873.770,4948431.224,1190.830,GS MARK ABOVE TILE 206,3552008.872,4948389.415,1188.148,TOP 10" VCP TILE END REMOVAL 208,3552038.632,4948380.743,1188.651,TOP 6" VCP 209,3552080.104,4948361.294,1188.550,TOP VCP TILE 210,3552199.428,4948292.676,1193.542,GS SOFT AREA 211,3552180.491,4948303.539,1193.301,GS SOFT AREA 212,3552155.835,4948318.628,1193.140,GS SOFT AREA 213, 3552494.128, 4948293.581, 1199.418, CP MAG TOP RCP 214,3552166.241,4948306.025,1192.759,TRD 2.0' DIA REMOVAL 215,3552107.879,4948347.994,1187.950,FL 8" VCP TILE 216,3552145.860,4948324.954,1188.293,FL 8" VCP TILE 217,3552168.062,4948311.242,1188.439,FL 8" VCP TILE 218,3552190.242,4948297.779,1189.260,TOP 8" VCP TILE END REMOVAL 219,3552106.051,4948337.672,1192.137,TRD 4.0' DIA CLUSTER REMOVAL 220,3552181.323,4948233.665,1195.193,IR 58 BM 221,3552027.484,4948382.247,1188.263,TOP 10" DWHDPE TILE 222,3552037.332,4948378.683,1188.387,TOP 10" DWHDPE TILE END DAY 223,3552037.842,4948378.412,1188.539,TOP DWHDPE 10"*10"*6" TEE 224,3552038.156,4948379.247,1188.247,TOP 6" NONPERF TILE 225,3552012.578,4948390.366,1191.943,GS 226,3552066.014,4948367.597,1188.606,TOP 10" DWHDPE TILE 227,3552061.373,4948362.336,1191.975,GS 228,3552100.481,4948344.642,1192.422,GS 229,3552133.759,4948328.562,1192.835,GS 230,3552183.841,4948296.894,1193.228,GS 231,3552102.306,4948350.352,1188.790,TOP 10" DWHDPE TILE 232,3552128.931,4948342.191,1188.923,TOP 7" VCP TILE 0.62'TOPTOFL 233,3552120.715,4948339.954,1189.096,TOP 10"*10"*10" DWHPPEWYE TILE 234,3552139.296,4948329.181,1189.046,TOP 10" DWHDPE TILE END DAY 235,3552122.414,4948340.734,1188.971,TOP 10"/8" REDUCER 236,3552124.645,4948341.409,1189.056,TOP 8" SW NON PERF 237,3552127.530,4948341.564,1189.063,TOP 8" SW NON PERF 238,3552122.161,4948340.697,1189.115,TOP 10" WYE STUB 239,3552074.506,4948369.457,1192.584,TRD 4.0' DIA CLUSTER REMOVAL 240,3552481.511,4948229.742,1198.641,FENCE S 241,3552253.238,4948230.823,1195.541,FENCE N-S 242,3551999.158,4948230.958,1197.594,FENCE N-S 243,3551760.704,4948230.939,1198.816,FENCE N&E 300,3548126.326,4949557.172,1175.798,GS FIBEROPTIC 301,3548227.778,4949555.663,1175.859,GS FIBEROPTIC 302,3548278.886,4949558.845,1175.572,GS FIBEROPTIC 303,3548309.063,4949558.929,1175.537,GS FIBEROPTIC 304,3548335.822,4949558.633,1175.260,GS FIBEROPTIC 305,3548373.722,4949557.884,1174.582,GS FIBEROPTIC 306,3548382.973,4949557.639,1174.650,GS FIBEROPTIC 307,3548388.688,4949555.107,1174.988,SIGN FIBEROPTIC 308,3548401.500,4949557.491,1174.996,GS FIBEROPTIC 309,3548408.183,4949557.733,1174.844,GS FIBEROPTIC 310,3548417.171,4949557.999,1174.892,GS FIBEROPTIC 311,3548430.692,4949556.926,1175.147,GS FIBEROPTIC 312,3547245.598,4952233.429,1173.194,READING 400, 3547895.603, 4950130.412, 1176.124, EOG 401,3547895.361,4950076.538,1175.780,EOG 402,3547921.535,4950109.538,1175.991,EOG

-3-

R:\6501 DD25 5-17-18RB.txt

403,3547920.263,4950081.924,1175.576,EOG 404,3547909.728,4950074.307,1175.614,EOG 405,3547896.843,4950027.860,1175.358,GS 406,3547897.215,4949933.772,1174.930,GS 407,3547897.927,4949838.443,1173.721,GS 408,3547898.932,4949737.857,1173.934,GS 409,3547900.114,4949657.684,1176.814,GS CROP/ GRASS 410,3547900.323,4949655.898,1177.178,GS GRASS 411,3547900.171,4949652.786,1178.698,GS GRASS 412,3547900.341,4949633.700,1179.663,GS GRASS 413,3547800.115,4949636.220,1178.832,GS GRASS 414,3547800.196,4949641.089,1178.142,GS GRASS 415,3547799.522,4949654.117,1177.326,GS GRASS 416,3547799.550,4949655.747,1176.429,GS CROP/GRASS 417,3547799.056,4949657.916,1176.184,GS 418,3547821.822,4949652.846,1178.147,LONE WFP 419,3547798.806,4949731.693,1173.905,GS 420,3547798.526,4949831.245,1173.084,GS 421,3547797.851,4949925.998,1174.962,GS 422,3547797.086,4950028.795,1176.930,GS 423,3547796.924,4950130.259,1176.313,GS 424,3547700.368,4950136.346,1177.388,GS 425,3547700.213,4950035.383,1177.735,GS 426,3547700.443,4949934.748,1175.208,GS 427,3547701.361,4949834.818,1172.896,GS 428,3547701.516,4949736.473,1172.536,GS 429,3547701.102,4949657.474,1174.535,GS CROP/GRASS 430,3547701.597,4949655.569,1174.802,GS GRASS 431,3547702.224,4949646.229,1175.276,GS GRASS 432,3547702.161,4949635.535,1176.063,GS GRASS 433,3547599.520,4949634.536,1174.783,GS GRASS 434,3547598.575,4949645.192,1174.845,GS GRASS 435,3547599.140,4949653.495,1174.397,GS GRASS 436,3547599.188,4949656.144,1173.769,GS GRASS 437,3547599.479,4949658.319,1173.644,GS CROP/GRASS 438,3547601.572,4949736.654,1172.509,GS 439,3547601.357,4949836.293,1173.650,GS 440,3547601.054,4949929.979,1174.772,GS 441,3547600.847,4950034.317,1175.965,GS 442,3547600.748,4950136.419,1177.209,GS 443,3547501.139,4950136.632,1176.423,GS 444,3547501.251,4950036.806,1175.211,GS 445,3547501.400,4949935.667,1174.129,GS 446,3547501.705,4949834.884,1173.402,GS 447,3547501.503,4949737.095,1172.867,GS 448,3547501.465,4949656.686,1172.887,GS CROP/GRASS 449,3547501.316,4949653.599,1173.303,GS GRASS 450,3547499.407,4949645.239,1173.602,GS GRASS 451,3547499.414,4949638.948,1173.712,GS GRASS 452,3547492.064,4949626.360,1174.362,SIGN RR 1/2 (26+70) 453,3547400.851,4949636.712,1173.603,GS GRASS 454,3547401.029,4949652.136,1173.300,GS GRASS 455,3547400.568,4949654.451,1172.592,GS CROP/GRASS 456,3547401.251,4949737.335,1173.192,GS 457,3547401.809,4949836.273,1174.641,GS 458,3547402.200,4949936.194,1174.865,GS 459,3547401.960,4950034.968,1175.062,GS 460,3547401.749,4950136.682,1175.850,GS 461,3547302.272,4950136.866,1175.233,GS 462,3547302.602,4950035.779,1175.329,GS 463,3547302.775,4949936.450,1175.287,GS 464,3547302.018,4949836.266,1174.476,GS 465,3547301.225,4949736.951,1173.057,GS 466,3547301.187,4949652.240,1171.905,GS CROP/GRASS

467,3547300.737,4949646.858,1171.490,GS GRASS 468,3547302.192,4949639.609,1171.801,GS GRASS 469,3547287.675,4949651.973,1172.370,GS CROP/GRASS 470,3547268.075,4949655.810,1172.341,GS CROP/GRASS 471,3547256.306,4949669.047,1172.400,GS CROP/GRASS 472,3547256.160,4949669.117,1172.358,GS CROP/GRASS 473,3547253.769,4949699.212,1172.843,GS CROP/GRASS 474,3547251.323,4949699.188,1173.210,GS GRASS 475,3547249.311,4949699.839,1173.255,LONE SFP 476,3547249.265,4949673.336,1172.340,GS GRASS 477,3547249.147,4949672.978,1172.174,E SIDE RR TIE POST 478,3547248.154,4949652.520,1171.847,W SIDE RR TIE POST FENCE S&REM E 479,3547248.119,4949644.228,1172.153,GS TREE BOULDER AREA 480,3547239.036,4949651.670,1172.411,W SIDE RR TIE BP 481,3547235.206,4949651.935,1172.873,GS TREE BOULDEP AREA 482,3547228.482,4949656.438,1172.640,GS TREE BOULDEP AREA 483,3547236.944,4949666.497,1173.231,GS TREE BOULDEP AREA 484,3547249.705,4949667.016,1172.155,GS TREE BOULDEP AREA 485,3547256.032,4949655.522,1172.104,GS TREE BOULDEP AREA 486,3547263.277,4949652.871,1172.328,GS TREE BOULDEP AREA 487,3547271.316,4949639.441,1173.131,GS TREE BOULDEP AREA 488,3547280.435,4949640.041,1172.783,GS GRASS 489,3547279.770,4949647.638,1172.292,GS GRASS 490,3547254.012,4949737.401,1173.524,GS CROP/GRASS 491,3547252.583,4949737.393,1173.897,GS GRASS 492,3547250.017,4949737.568,1174.492,GS GRASS 493,3547249.660,4949746.182,1174.648,FNB START TO EAST 494,3547254.904,4949837.948,1174.898,GS CROP/GRASS 495,3547251.820,4949838.350,1175.398,GS GRASS 496,3547250.389,4949841.313,1175.854,FNB E-W 497,3547254.780,4949942.974,1175.513,GS CROP/GRASS 498,3547253.313,4949944.721,1175.881,GS GRASS 499,3547250.403,4949945.356,1176.550,FNB E-W 500,3547255.239,4950038.451,1175.639,GS CROP/GRASS 501,3547252.834,4950039.056,1175.986,GS GRASS 502,3547250.337,4950039.490,1176.431,FNB E-W 503,3547255.339,4950137.141,1175.258,GS CROP/GRASS 504,3547253.486,4950137.479,1175.650,GS GRASS 505,3547250.309,4950142.613,1175.812,FNB E-W 506,3547940.253,4950110.793,1175.733,EOG 507,3547940.081,4950080.685,1175.594,GS 508,3547940.456,4950028.546,1175.231,GS 509,3547940.684,4949974.326,1174.656,GS 510,3547941.193,4949907.513,1174.136,GS 511,3547942.020,4949840.197,1173.698,GS 512,3547942.375,4949775.487,1173.404,GS 513,3547943.266,4949722.480,1174.078,GS 514,3547948.141,4949656.447,1176.380,GS CROP LN 515,3547948.558,4949648.621,1179.032,GS 516,3548038.938,4949656.348,1175.256,GS 517,3548038.454,4949649.187,1176.073,GS 518,3548038.598,4949633.647,1177.815,GS 519,3548037.499,4949724.318,1174.022,GS 520,3548037.146,4949791.765,1173.915,GS 521,3548036.268,4949869.942,1174.523,GS 522,3548035.380,4949946.125,1175.015,GS 523,3548035.400,4950024.213,1175.065,GS 524,3548153.001,4950041.677,1175.521,GS 525,3548152.776,4949963.181,1175.914,GS 526,3548153.371,4949882.029,1175.228,GS 527,3548153.825,4949805.857,1174.316,GS 528,3548153.729,4949731.391,1173.778,GS 529,3548157.941,4949656.085,1173.599,GS 530,3548230.996,4949655.004,1173.866,GS CROP LN

R:\6501 DD25 5-17-18RB.txt

-5-

R:\6501 DD25 5-17-18RB.txt	0
531,3548229.025,4949718.512,1174.054,GS	
532,3548228.117,4949793.425,1174.755,GS	
533,3548227.938,4949887.179,1175.622,GS	
534, 3548227.354, 4949974.978, 1175.943, GS	
535, 3548336.475, 4949983.190, 1175.915, GS	
536,3548336.906,4949898.334,1175.664,GS	
537, 3548338.200, 4949812.242, 1174.729, GS	
538,3548339.204,4949725.207,1174.095,GS	
539,3548331.102,4949654.081,1174.174,GS	
540,3548377.526,4949551.664,1174.395,GS	
541,3548374.070,4949551.315,1174.677,GS	TILE LOCATE
542,3548370.131,4949553.394,1174.827,GS	TILE LOCATE
543,3548365.655,4949561.133,1174.512,GS	TILE LOCATE
544,3548357.273,4949569.791,1174.414,GS	
545,3548351.955,4949576.682,1175.046,GS	
546, 3548340.134, 4949593.135, 1179.017, GS	
547, 3548389.783, 4949530.719, 1174.380, GS	
548,3548456.067,4949530.818,1174.574,GS	
549,3548284.994,4949531.917,1175.404,GS	
550,3548452.038,4949452.023,1173.989,GS	
551,3548553.085,4949448.779,1174.272,GS	
552,3548352.920,4949449.121,1173.999,GS	
553,3548466.730,4949429.544,1169.435,FL	BROKEN TOP 10" HICKENBOTTOM
554,3548472.050,4949428.953,1174.253,GS	
555,3548469.977,4949429.364,1174.532,Gs	
556,3548467.369,4949429.566,1173.886,GS	
557,3548465.732,4949429.676,1173.874,GS	
558, 3548463.640, 4949429.513, 1174.548, GS	
559, 3548461.591, 4949429.785, 1174.252, GS	
560,3548466.664,4949425.634,1174.196,GS	
561,3548466.808,4949426.723,1174.323,GS	
562,3548466.653,4949428.893,1173.791,GS	
563,3548466.649,4949430.155,1173.829,GS	
564,3548466.722,4949432.476,1174.753,GS	
565,3548466.844,4949434.570,1174.235,GS	
566,3548468.902,4949427.837,1174.301,GS	
567,3548469.061,4949431.692,1174.799,GS	
568,3548464.484,4949432.120,1174.749,GS	
569,3548463.866,4949427.619,1174.457,GS	
570,3548450.525,4949430.281,1174.260,GS	
571, 3548479.695, 4949428.977, 1174.141, GS	
572,3548409.361,4949351.628,1174.310,GS	
573,3548423.647,4949296.514,1174.845,GS	
574,3548511.738,4949371.635,1174.472,GS	
575,3548594.165,4949371.440,1175.585,GS	
576,3548574.035,4949291.428,1176.113,GS	
577,3548664.958,4949290.937,1177.391,GS	
578,3548633.536,4949213.563,1176.443,GS	
579,3548722.764,4949213.570,1176.915,GS	
580,3548541.610,4949213.890,1175.659,GS	
581,3548696.036,4949133.589,1177.727,GS	
582,3548785.894,4949133.227,1178.456,GS	
583, 3548604.365, 4949133.690, 1176.223, GS	
584,3548373.939,4949548.647,1174.540,GS	
585,3548416.015,4949549.314,1174.837,GS	
586,3548461.631,4949549.916,1175.222,GS	
587,3548331.343,4949550.671,1175.340,GS	
588,3548286.706,4949551.452,1175.694,GS	
8011,3539544.190,4946944.550,1153.580,A	
8011 GNSS, 3539544.190, 4946944.550, 1153.	580,Autonomous Setup

8011_GNSS, 3539544.190, 4946944.550, 1153.580, Autonomous Setup

-6-

Drainage District:

#38 Lat 4

Investigation Summary:

- Landowner in the SE¼ NE¼ Section 15 Township 89 North, Range 22 West reported standing water in field and unable to harvest 15 acres, but they had a contractor that could be on-site within 2 days.
- Called landowner on November 1, 2018 and left message with no response to date.
- Visual observation found standing water along the presumed route of the Lateral 4 tile on both sides of the fenceline between landowner and neighbor to the north. Landowner has harvest corn at location of standing water, but neighbor to the north has unharvested beans in the standing water.
- Visual observation also found standing water just north of 120th Street at the presumed connection of the Lateral 4 tile and the Main tile in the SW¼ SE¼ of Section 10.
- Drainage intake in the south ditch of 120th Street (offset from Lateral 4) was observed to be dry.
- Aerial photography indicates the area north of 120th Street to have been wet within the last 5 years as well.

Contractor Time and Materials (spent while CGA was on-site):

None recorded, as only investigation was performed.

Additional Actions Recommended:


- If landowner does not have a contractor on call, assign project to the lottery system.
- Starting on north side of 120th Street and working upstream, excavate Lateral 4 tile at regular intervals to determine cause of standing water.






Drainage Work Order Request For Repair Hardin County

Date:	10/29/2018	11-1-18=7 Called + left
Work Order #:	WO0000231	- indtleft
Drainage District:	Drainage Districts \DD 38 (51063)	message
Sec-Twp-Rge:	<u>15-89-22</u> Qtr Sec: <u>NE</u>	message
Location/GIS:	89-22-15-200-004	
Requested By:	Justin Huebner	
Contact Phone:	(641) 780-1423	
Contact Email:		
Landowner (if different):		· · · · · ·
Description: Repair labor, material	DD 38 Lat 4 - Water standing SW of hog buildin except 15 acres under water. Would love to hav & could have a contractor out there in 2 days. F s and equipment:	ve it fixed right away to finish harvesting
Repaired By:		Date:
	order # and send statement for services to:	Hardin County Auditor's Office Attn: Drainage Clerk 1215 Edgington Ave, Suite 1 Eldora, IA 50627 Phone (641) 939-8111 Fax (641) 939-8245
		Data
whinen:		Date:




CONSTRUCTION ENGINEERING OBSERVATION REPORT	DATE:		11/5/18
PROJECT NUMBER:	DAYS OF WE	EK:	S MT WT F
COUNTY, ROUTE, ROAD:	SHEET NO.		OF
LUCATION: DAVE, BETWEEN 120TH PNO 125TH			
DESCRIPTION OF WORK AND MATERIAL USED FOR NAME, ITEM NO. AND LOCATION	EACH OPERATIO		JDING CONTRACTOR/S
LOOKED C SITE WITH STANDING LOD			Corns HAS BREAL
PILLED. GOUSE drewn STREAM ON Q LAT.	4, THER IS S	TANONE	BEANS IN WATER
JUST S. OF 120TH ST., ALSO THERE IS STAD	DING WATER	Jast M	L. OF 12074
@ MAIN (20") AUD LATY (14") THIS IS	PROBABLY TO	4K FIRST	PLACE TO
INVESTIGATIC. THEN WHEN PSTREAM. TO	RA IS A H" A	E INTA	RISER IN
S. diret OF BOTH ST., NOT ON LAT 4 AND	15 dry, Con	NO NOT	SEE Any OTHER WET
· · · · · · · · · · · · · · · · · · ·	AREAS	on MA	IN TO LAT I (BIGH)
			•
CAISLE REWED TRY TO 1 STANDAGE WATER	FIND AND INSPECT L	AT 4 NOR	14 OF 1201H
ATTA	<u> </u>	11	
MAIN	12000		
4" INTRICE d	***	11	•
		1	
CTANOIN	C BEANS IN WATER	Lar.	•
		1 8	
	* *		
BIERED CORN A	X		
	A		· · · ·
	- X		-
(257)			
	Con ry		
-		*	
-	•m	¥	
-		<u> </u>	
Certify that the work described in this report was incorporat	ed into this contract	unless oth	etwise noted
Observer's Signature:	Date Prepared:	, and one of the	1.5/10
Reviewed by:	Engineer	/	0/10
			Date Reviewed





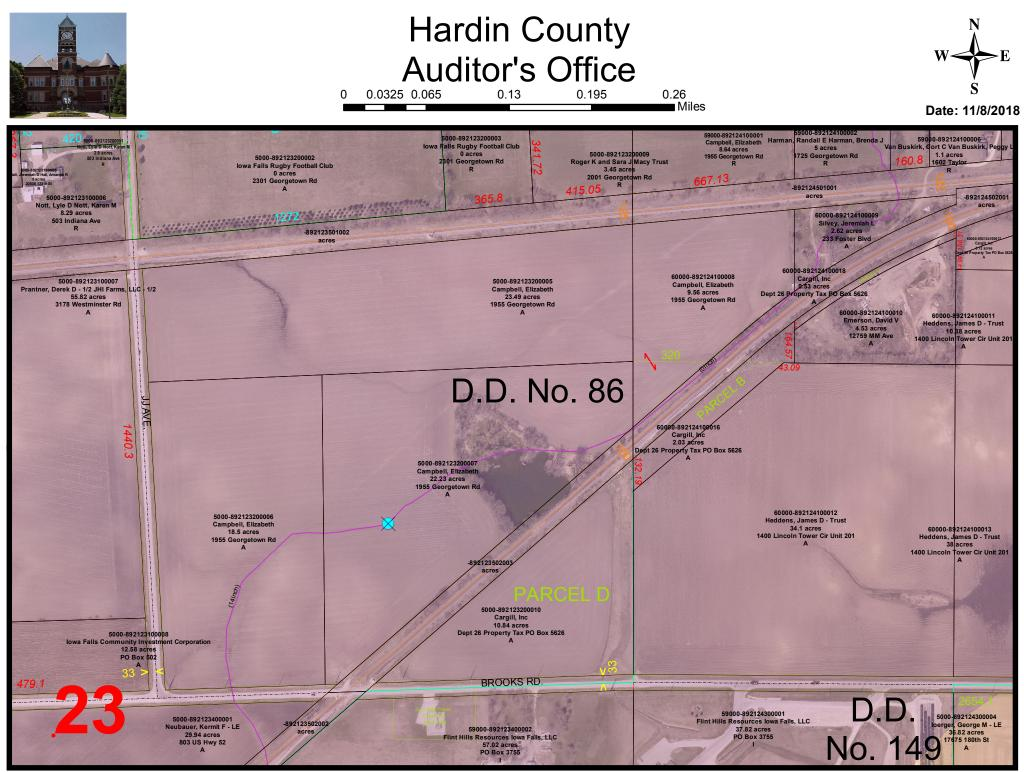
WATER STANDING @ UPPER END OF LATH @ HOG HOUSE





Drainage Work Order Request For Repair Hardin County

Date:	11/7/2018				
Work Order #:	WO00000236				
Drainage District:	Drainage Districts \DD	0 86 (51114	L)		
Sec-Twp-Rge:	23-89-21	Qtr Sec:	NE		
Location/GIS:	89-21-23-200-007				
Requested By:	Tom Campbell				
Contact Phone:	<u>(641) 373-2422</u>				
Contact Email:	tcampbell@iowapowe	er.com (Eliz	zabeth 641-648-	9040)	
Landowner (if different):	Elizabeth Campbell				
Description:	DD 86 - Tile damage o	n property	,		
2000.000		in property			
Repair labor, material	s and equipment:				
Repaired By:				_ Date:	
Please reference work	corder # and send stat	ement for	services to:	Hardin County Auditor's Office	
				Attn: Drainage Clerk	
				1215 Edgington Ave, Suite 1	
				Eldora, IA 50627	
				Phone (641) 939-8111	
				Fax (641) 939-8245	
For Office Use Only					
Approved:				_ Date:	



The Data is provided "as is" without warranty or any representation of accuracy, timeliness or completeness. The burden for determining accuracy, completeness, timeliness, merchantability and fitness for or the appropriateness for use rests solely on the requester. Hardin County makes no warranties, express or implied is to the use of the Data. There are no implied warranties of merchantability or fitness for a particular purpose. The requester acknowledges and accepts the limitations of the Data, including the fact that the Data is dynamic and is in a constant state of maintenance, correction and update. Cadastral Data represents land ownership, but does not define it. This Data does not replace a legal survey.

Tina Schlemme

From:	Lee Gallentine <lgallentine@cgaconsultants.com></lgallentine@cgaconsultants.com>
Sent:	Wednesday, November 07, 2018 12:41 PM
То:	Lee Gallentine; Tina Schlemme
Subject:	Fwd: Tile blowout on Elizabeth Campbell's property
Attachments:	IA083_F6466_T10524.pdf

Tom,

Thank you for the follow up email and map. I don't know if the District Trustees are aware of this issue on DD 86 or not, so I am forwarding this to the Drainage Clerk for review and approval by the District Trustees. Please let me or her know if you have any questions. Thanks,

Lee

Sent from my U.S.Cellular© Smartphone

----- Original message ------From: Tom Campbell <tcampbell@iowapower.com> Date: 11/7/18 12:24 PM (GMT-06:00) To: Lee Gallentine <LGallentine@cgaconsultants.com> Subject: Tile blowout on Elizabeth Campbell's property

Hello Lee,

I left a voice mail and thought it would be best to follow up with a map of where the tile damage is located on my mother's property.

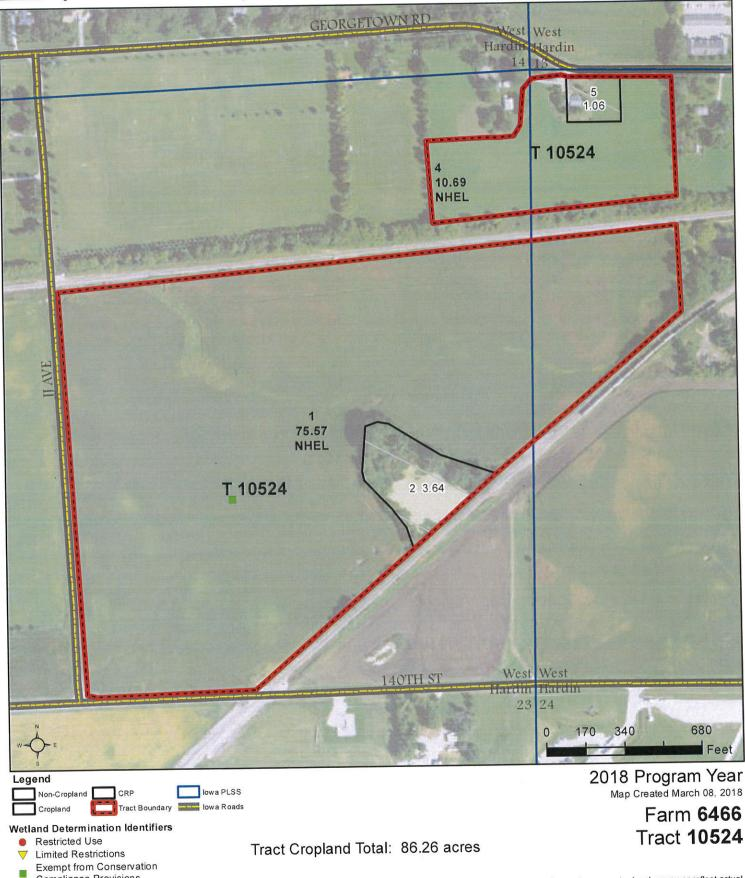
Here address is 1955 Georgetown Rd, Iowa Falls. 641-648-9040.

Thank you,

Tom Campbell Iowa Falls 641-373-2422



United States Department of Hardin County, Iowa Agriculture



Compliance Provisions United States Department of Agriculture (USDA) Farm Service Agency (FSA) maps are for FSA Program administration only. This map does not represent a legal survey or reflect actual ownership; rather it depicts the information provided directly from the producer and/or National Agricultural Imagery Program (NAIP) imagery. The producer accepts the data 'as is' and assumes all risks associated with its use. USDA-FSA assumes no responsibility for actual or consequential damage incurred as a result of any user's reliance on this data outside FSA Programs. Wetland identifiers do not represent the size, shape, or specific determination of the area. Refer to your original determination (CPA-026 and attached maps) for exact boundaries and determinations or contact USDA Natural Resources Conservation Service (NRCS).

REGULAR DRAINAGE MEETING

9/26/2018 - Minutes

1. Open Meeting

Hardin County Board of Supervisors Chairman, BJ Hoffman, opened the meeting. Also present were Supervisors, Lance Granzow and Renee McClellan; Lee Gallentine with Clapsaddle-Garber Associates (CGA); Drainage Clerk, Tina Schlemme.

2. Approve Agenda

Granzow moved, McClellan seconded to approve the agenda as presented. All ayes. Motion carried.

3. Approve Minutes

McClellan moved, Granzow seconded to approve the minutes of the September 19, 2018 regular drainage meeting. All ayes. Motion carried.

4. Approve Claims For Payment

McClellan moved, Granzow seconded to approve the claims for payment with pay date of Friday, September 28. 2018. All ayes. Motion carried.

DD 22 Eng Svcs 7/21-8/18/18	Clapsaddle-Garber Assoc	\$3	,691.46
DD 26 LAT 4 ENG SVCS 11/18/17-8/18/18	Clapsaddle-Garber Assoc	\$1	,156.95
DD 167 ENG SVCS 7/13-9/14	Clapsaddle-Garber Assoc	\$	274.90
DD 25 LAT 3 COMM RE UPRR REPAIR 6/1-9/14/18	Clapsaddle-Garber Assoc	\$	384.90
DD 41 ENG SVCS 8/3-9/14/18	Clapsaddle-Garber Assoc	\$	488.30
DD 52 LEGAL FEES RE TREES	The Davis Brown Law Firm	\$	605.00
DD 52 ENG SVCS 8/3-9/14/18	Clapsaddle-Garber Assoc	\$	296.10
DD 55-3 LAT 12 ENG SVCS 7/13-9/14/18	Clapsaddle-Garber Assoc	\$	520.15
DD 77 ENG SVCS 8/3-9/14/18	Clapsaddle-Garber Assoc	\$	913.65
DD 143 ENG SVCS 7/6/18-9/14/18	Clapsaddle-Garber Assoc	\$3	,010.00
DD 148 ENG SVCS 7/20-9/14/18	Clapsaddle-Garber Assoc	\$	221.70

5. DD 25 - Discuss, With Possible Action, Contractor Updates It was discussed that contractor, Farm Tile Pro, would like to terminate their contract because of the delay of project. They have submitted an invoice for bond cost of \$4,926.00. Gallentine stated these actions were within the contract policies. Granzow moved, McClellan seconded to approve the contract cancelation and payment of invoice only when Farm Tile Pro submits receipt of the actual bond cost and verifies that there will be no further claims or fees submitted for this project. All ayes. Motion carried.

- DD 52 Discuss, With Possible Action, Project Updates Gallentine stated he has not received any response from Piel Manufacturing regarding the tree situation. McClellan moved, Granzow seconded to instruct Attorney, Mike Richards, to file a petition. All ayes. Motion carried.
- DD 124 Discuss, With Possible Action, Blowouts Discovered
 It was brought to the Trustees attention that while out locating the tile for Midland, there were several blowouts in
 the tile leading from the road to the outlet. The Trustees agreed to hold a landowner meeting after harvest on
 Wednesday, December 5, 2018 at a time to be determined, to discuss the situation with the landowners. All ayes.
 Motion carried.
- Approve Resolution 2018-1 Regarding Projects Involving Railroad Entities Schlemme updated the Trustees that Attorney, Mike Richards, had made a few minor changes to the resolution. He wanted the trustees to understand that if the 468.109 notice is served, that it is being demanded they perform the work. Therefore, they can still do the work themselves if they want. Granzow moved, McClellan seconded to approve Resolution 2018-1 Drainage Projects Involving Railroad Entities. Roll Call: Granzow, aye. McClellan, aye. Hoffman, aye. Motion carried.

9. Other Business

Schlemme presented the utility letter from Attorney, Mike Richards, to serve Windstream and Rural Water. Schlemme will send the letter from the Trustees directly to Radcliffe Telephone because of an attorney conflict. Granzow moved, McClellan seconded to approve the utility letter. It was discussed that Schlemme should contact the Hardin County Engineer's Department to inform them if these entities apply for utility permits with secondary roads, that they advise the board of such. All ayes. Motion carried.

DD 55-3 Lat 12 - It was discussed that Schlemme should serve the railroad the 30 day notice for construction to begin.

DD 55-3 Lat 9A - It was discussed that landowner, Joel with Kielsmeier Farms, had called with concerns regarding the recent project. He stated that his drainage is worse than before and that he believes part of the problem is due to the tile being 18 feet underground. Hoffman stated that he will call Joel to discuss.

DD 22 - Madden's request for a culvert was discussed. The Trustees agreed that if a culvert is installed an annexation will need to take place. Different options were discussed to cap the tile when not being used or for Madden to communicate with the Engineer's Office to close the road and pump manure over the road. The Trustees agreed that they would allow Hardin County Engineer, Taylor Roll, use his best judgement on how to proceed.

Gallentine updated the Trustees that contractor, Paul Williams, had emailed him concerns regarding the Trustees direction of grouping multiple repairs together rather than separate jobs. He is small enough that he cannot do the large projects. He also suggested the Trustees keeping inventory on hand for him to use and then billing just labor. The Trustees agreed that Williams should come to the next meeting to discuss it in person.

DD 34 - Gallentine updated the Trustees that he not received the proof of insurance or hourly rates from Hall Excavating yet. If nothing is received by next week, Schlemme is to contact landowner, Craig Johnson, and contractor, Hall Excavating to see how to move forward.

10. Adjourn Meeting

McClellan moved, Granzow seconded to adjourn the meeting. All ayes. Motion carried.

Drainage District:

#146

Investigation Summary:

- Landowner in NE¼ Section 15 Township 86 North, Range 20 West reported an eroded outlet possibly due to beaver activity from previous year.
- Visual observation found 20 feet of 18-inch rusty CMP (presumed Main tile outlet) washed out and exposed due to erosion. Just upstream, found a collapsed section of presumed Main tile.
- Visual observation also found large area eroded to east due to overland flow of water with possible eroded surface drain. Erosion area begins near presumed Main tile path upstream of existing outlet.
- Finally, visual observation tree in vicinity of Main tile outlet.

Contractor Time and Materials (spent while CGA was on-site):

None recorded as only visual observation was performed.

Additional Actions Recommended:

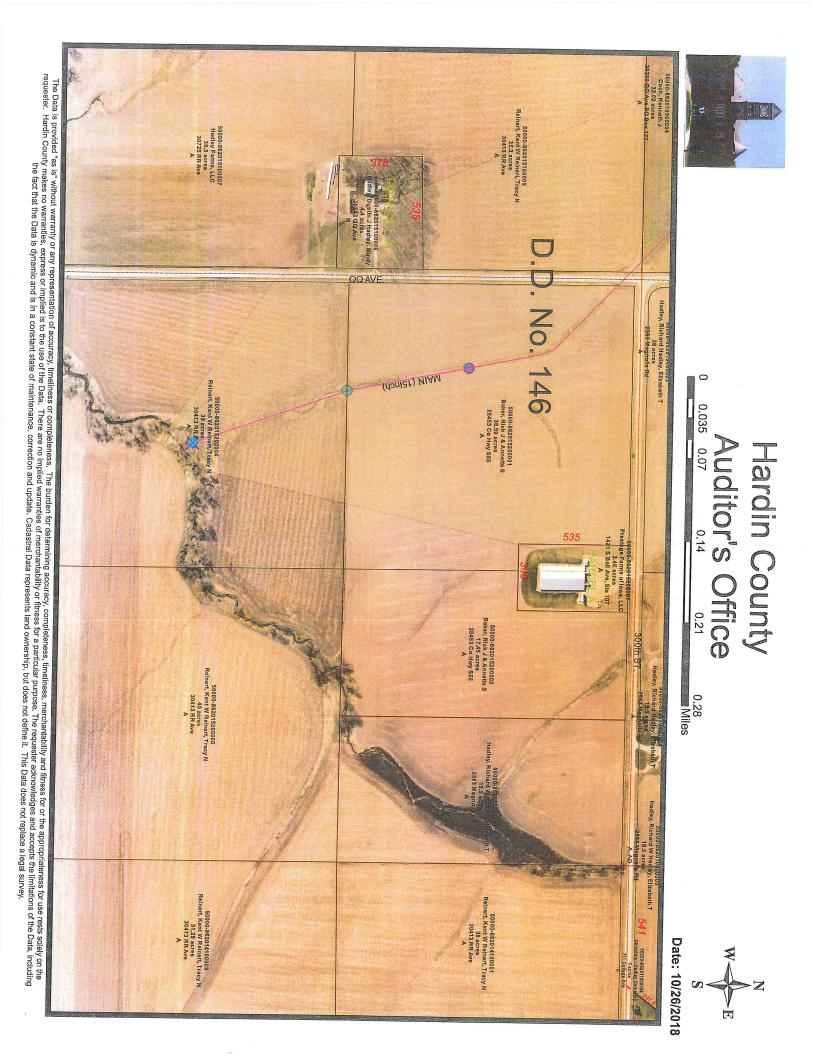
- Remove tree and either treat stump or remove stump to prevent regrowth.
- Remove existing rusty CMP Main tile outlet and excavate Main tile upstream far enough to install new 40-feet long CMP Main tile outlet with rodent guard.
- Install said new outlet and armor bank around the same with revetment stone.
- Total estimated construction cost will be between \$10,000-\$15,000 depending on amount of Main tile that needs to be replaced at collapsed section of Main tile.
- If desired the eroded area to the east could be repaired, but it is unclear at this point if this is the responsibility of the Drainage District or not and what regulatory permitting there would be.





Drainage Work Order Request For Repair Hardin County

Date:	10/26/2018	·
Work Order #:	W00000228	
Drainage District:	Drainage Districts \DD 146 (51158)	
Sec-Twp-Rge:	<u>15-86-20</u> Qtr Sec: <u>NE</u>	
Location/GIS:	86-20-15-200-004	
Requested By:	Kent Reinert	· ·
Contact Phone:	(641) 640-5431	
Contact Email:		
Landowner (if different):		
Description: Repair labor, material	DD 146 - Outlet is eroded with hole about 15 fo so not sure if caused damage. End rows are ha of field. s and equipment:	eet into field. Had a beaver dam last year rvested so have access from south edge
Repaired By:		Date:
Please reference work	order # and send statement for services to:	Hardin County Auditor's Office Attn: Drainage Clerk 1215 Edgington Ave, Suite 1 Eldora, IA 50627 Phone (641) 939-8111 Fax (641) 939-8245
For Office Use Only		
Approved:		Date:



•		-
CONSTRUCTION ENGINEERING OBSERVATION REPORT	DATE:	11 /5 /18
PROJECT NUMBER:	DAYS OF WEEK:	SMTWTF
COUNTY, ROUTE, ROAD:	- SHEET NO.	OF
LOCATION: QQ AVE. 300m SE	-	
CALLED AND TALLED TO KENT REINVERT HE SALD COMP WAS PUT IN 15 + YEARS FOUND 20' SIEC. OF 18" RUSTY COMP., COLLAPSED THE COMP CONNECTION, A COLLAPSED THE COMP CONNECTION, A COLLAPSED THE COMP CONNECTION, A	MUDDY CONDIDIONS ABOUT DEIVING IN PED. Disconnected From U. Dirt is UDSDRD	Т. Стр сотикт Тик ; трузк Дилау Глат
A Box ELORG TREE SHOULD ALSO BR	TAKEN CARE OF DWD H	amazo.
	-	
		1
	G"CMP BROLEN	
Est Et wash	TUDUT	-
	Cmp D	
× ,	<u> </u>	
Силарько		
TUR T		
Zoʻ cmp 18 ⁿ Rosty		
(. %.	·
-	****	
	• •	
Certify that the work described in this report was incorpor	ated into this contract unless	omerwise noted.
	ated into this contract unless Date Prepared:	u / 5 / 18
Certify that the work described in this report was incorpor Observer's Signature:		$\frac{11/15}{18}$


·* .

.

-







Tina Schlemme

From: Sent: To: Subject: Lee Gallentine <LGallentine@cgaconsultants.com> Thursday, November 08, 2018 3:31 PM Tina Schlemme RE: DD 148

Tina,

As I mentioned, we took some preliminary shots on the main open ditch. After looking at them, it appears that the main open ditch has between ½' and 3' of silt for over 3,700' of its length. Unfortunately, the deepest silt is at the upper end of the main open ditch and the 24" main tile can no longer freely outlet (which is what alerted us to the issue). I haven't ran an opinion of probable construction cost, but I am sure that a cleanout would be over \$50,000 and that an Engineer's Report with hearing would be required. Could you please forward this on to the District Trustees and put it on the agenda for next week? Thanks,

Lee O. Gallentine, PLS & PE Vice President



Clapsaddle-Garber Associates, Inc. (CGA) 739 Park Avenue Ackley, Iowa 50601

Office:641-847-3273 Mobile: 515-689-5339 Igallentine@cgaconsultants.com www.cgaconsultants.com

Ackley | Ames | Cedar Falls | Marshalltown | Webster City



From: Lee Gallentine <LGallentine@cgaconsultants.com> Sent: Wednesday, November 07, 2018 10:51 AM To: Tina Schlemme <TSchlemme@hardincountyia.gov> Subject: Re: DD 148

Tina,

Thanks for checking. Since we were out there, we went ahead and took some preliminary shots on the flowline. After we take a look at that data, we will report to the District Trustees how much silt there is. Thanks,

Lee

Sent from my U.S.Cellular[©] Smartphone

From: Tina Schlemme <<u>TSchlemme@hardincountyia.gov</u>> Date: 11/3/18 4:34 PM (GMT-06:00) To: Lee Gallentine <<u>LGallentine@cgaconsultants.com</u>> Subject: DD 148

I looked at the records for DD 148 and see some work done in 1981 and a cleanout in 1984. There were beaver dams reported in 1993, 1995, 1997, 2001, 2003, 2004 and 2011. I don't show any other cleanout since 1984.

Thanks! Tina



Drainage District:

#165

Investigation Summary:

- Landowner reported a 3 feet deep depression between the fence and creek east of S Avenue in the SW¼ of Section 5 Township 89 North, Range 19 West.
- Visual observation found rusty 15-inch CMP (presumed Main tile) outlet with tree and brush in the immediate vicinity of said outlet.
- Visual observation also found blowout/sinkhole upstream (on presumed Main tile route) in fenceline. Tile is not visible since blowout/sinkhole is filled with approximately 15 tons of field stone.
- Finally, visual observation found that there are unharvested beans upstream in standing water on presumed route of Lateral 1 tile.

Contractor Time and Materials (spent while CGA was on-site):

None recorded, as only investigation was performed.

Additional Actions Recommended:

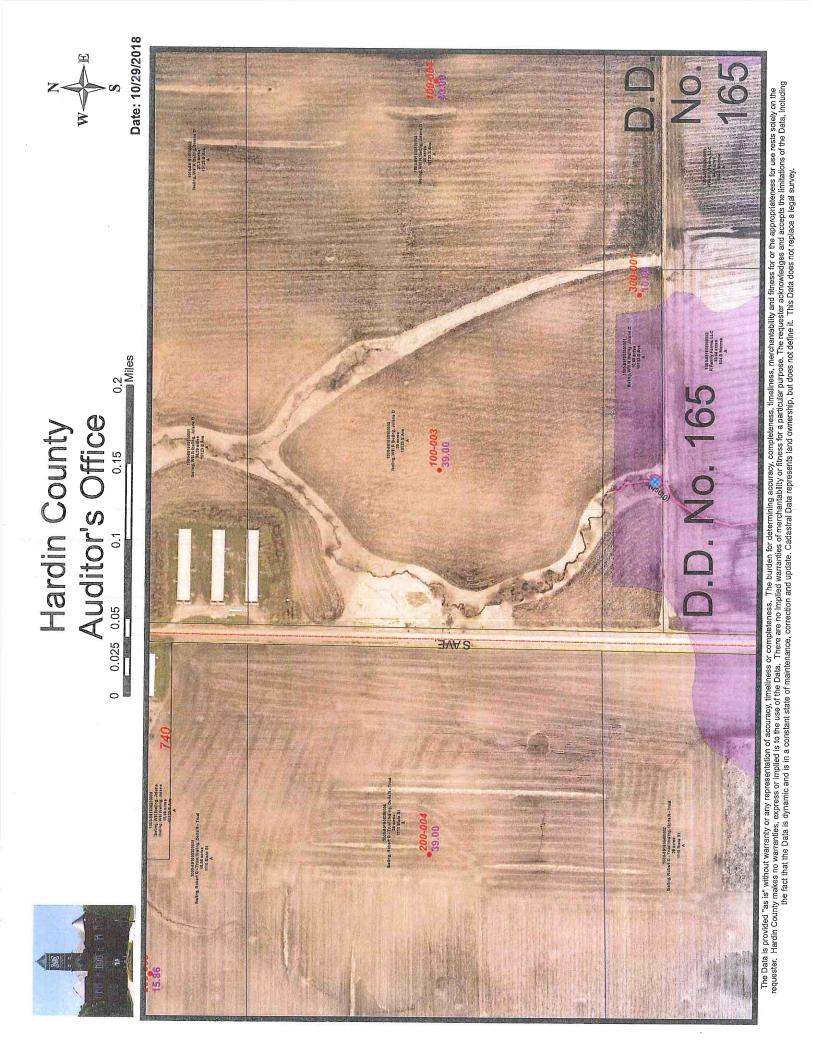
- Remove tree and brush and either treat stumps or remove stumps to prevent regrowth.
- Remove existing rusty CMP Main tile outlet and excavate Main tile upstream far enough to install new 40-feet long CMP Main tile outlet with rodent guard.
- Install said new outlet.
- Remove field stone from blowout/sinkhole and reuse the same to armor bank around the new outlet.
- Supplement said field stone with revetment stone as needed.
- Replace Main tile as needed in sinkhole/blowout.
- Total estimated construction cost will be between \$10,000-\$20,000 depending on amount of Main tile that needs to be replaced at sinkhole/blowout.
- If desired, additional investigation into the standing water on Lateral 1 could be ordered.





Drainage Work Order Request For Repair Hardin County

Date:	10/29/2018				
Work Order #:	WO00000232			· · · · · · · · · · · · · · · · · · ·	
Drainage District:	Drainage Districts \D	D 165 Main	(51180)		
Sec-Twp-Rge:	05-89-19	Qtr Sec:	SW		
Location/GIS:	89-19-05-300-001		·		
Requested By:	Bill Ibeling				
Contact Phone:	<u>(641) 373-1732</u>				
Contact Email:					
Landowner (if different):					
Description:	DD 65 Main - Depres Ave, south of hog bu			ween fence and creek just east of S out.	
Repair labor, material	s and equipment:				
Repaired By:				Date:	
Please reference work	corder # and send sta	tement for s	services to:	Hardin County Auditor's Office Attn: Drainage Clerk 1215 Edgington Ave, Suite 1 Eldora, IA 50627 Phone (641) 939-8111 Fax (641) 939-8245	
For Office Use Only					
Approved:		11		Date:	



	•		-
	CONSTRUCTION ENGINEERING OBSERVATION REPORT	DATE:	11/5/18
COT	DJECT NUMBER: UNTY, ROUTE, ROAD:	DAYS OF WEEK: SHEET NO.	SMTWTF
LOC	CATION:		
	CRIPTION OF WORK AND MATERIAL USED F ME, ITEM NO. AND LOCATION ROLD TO THE REAL MODE	FOR EACH OPERATION, INC.	
de	ROUELTO E-W FENCELN, E. OF S. AN	_ /	Found 15" cmp
Rust	y with Anakoreny 6"& TREE ON "	Top. Rum BRUGH ALSO	IN ARRA
40'		UST BR COMPSILE AND	
PUT		FANTHER UPLINE TO SI	W, 7 THINK LAT ,
BEAN	IS ARE STANDING IN WATTRE MANY !	tour Courses The on	LAT 1,
P	·		
	<u> </u>		· · · · · · · · · · · · · · · · · · ·
	A CONTRACT OF A		•
<u></u>		· /	
<u> </u>			
<u></u>			
		Led.	
	<u> </u>		•
,			· · ·
		× ×	
		1 WITH FIEL	D D
R		STONES	
F			······································
		· · ·	
5			
		/	
		LAT Z	
		12	
	WET AREA	(
	STANDAUG BEANS LAN		
		· · · · · · · · · · · · · · · · · · ·	
T Certif	fy that the work described in this report was incorpo	prated into this contract unless c	otherwise noted.
LOum	ver's Signature	Date Prepared:	
	voi s Dignaturo.		
Obser	wed by:	Engineer	3

Users\Ryken Standard Forms and Procedures\Company Forms\Construction Engineering Observation Report (1)

•

.

.

DD165 OUTLET CMP





WATTR BOULNG UP IN SINK HAVE

